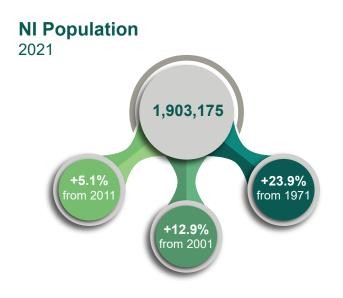
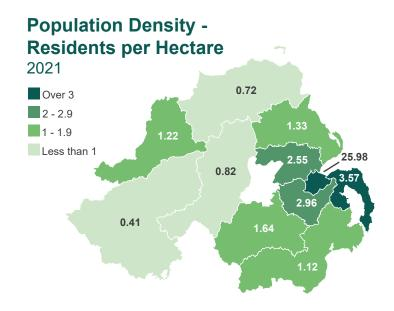


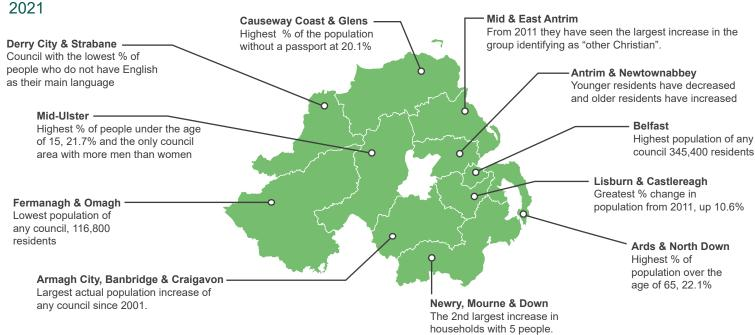
Census 2021

Source: Census, NISRA (September 2022)



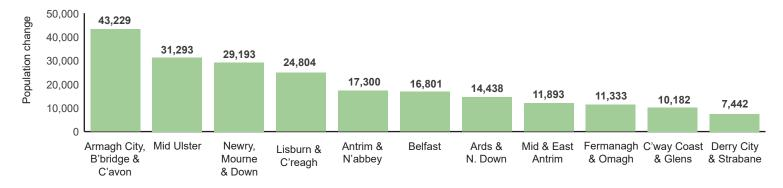


Population Highlights by Council Area



Population Change by Council Area

2001 - 2021



Age Bands as a % of Population

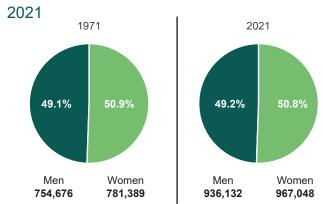


Percentage Change in Population by Age 2011 - 2021

All ages 5.1% 3.0% 0 - 14 -3.9% 15 - 39 7.5% 40 - 64 65+ 23.8% -5 5 25 0 10 15 20

Percentage change

Gender

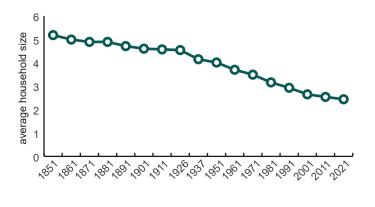


Females and Males by Age Band



Change in Average Household Size

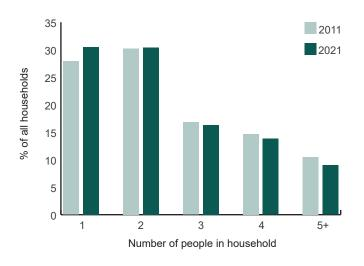
1851 - 2021



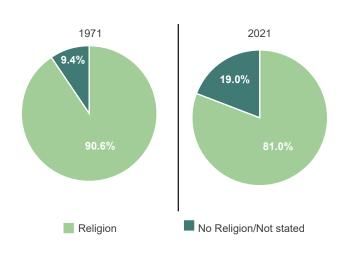
1851 1937 2021
Ave. Household Size Ave. Household Size 4.15 2.44

Household Size as a % of all Households

2011 - 2021

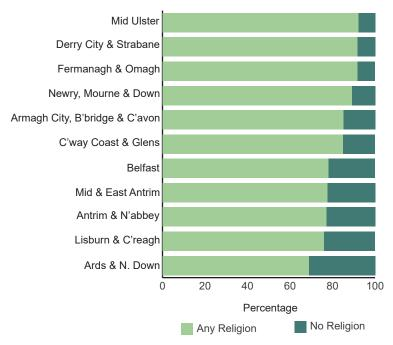


Religion 2021



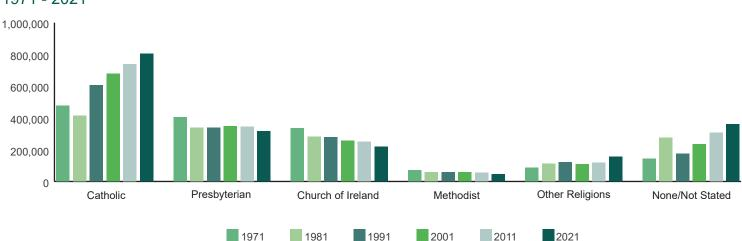
Religion by Council Area

2021



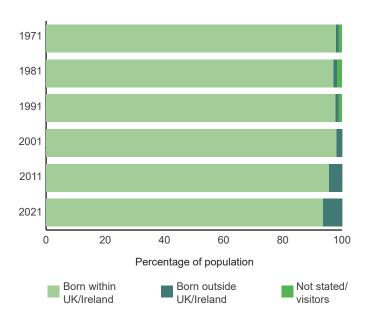
Religion 1971 - 2021



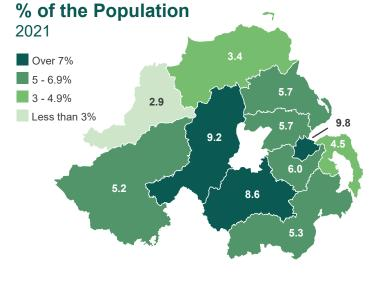


Birth Country

1971 - 2021

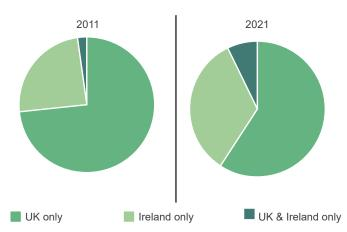


Those Born Outside UK/Ireland as a



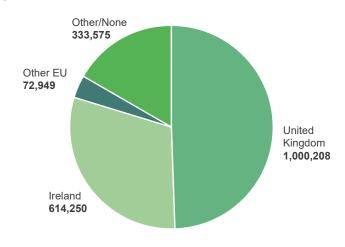
Passports Held by Residents -**UK & Ireland only**

2011 - 2021



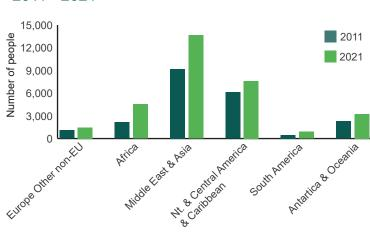
Passports Held by Residents

2021



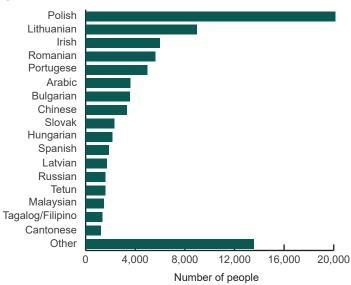
Passports Held by Residents (excl. UK/Ireland/EU)

2011 - 2021

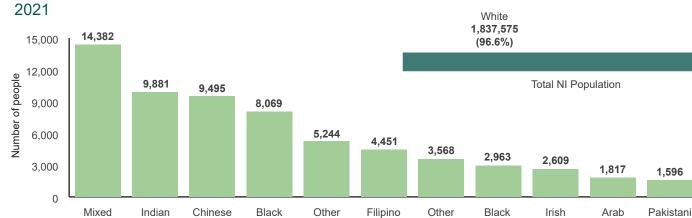


Main Language Spoken (excl. English)

2021



Ethnic Group (excl. white)



Asian

African

Ethnicities

Other

Traveller

Other

65,604

(3.4%)

1,529

Roma